

Larry Hogan, Governor Boyd K. Rutherford, Lt. Governor

Ben Grumbles, Secretary **Horacio Tablada**, Deputy Secretary

August 31, 2020

Somerset County Solid Waste and Drainage Dept c/o Charles Cavanaugh 11916 Somerset Ave Princess Anne, MD 21853

Re: Agency Interest Number: 134564

Tracking Number: 201961168

Tidal Authorization Number: 20-WQC-0042

Dear Charles Cavanaugh:

Your project did not qualify for approval under the Maryland State Programmatic General Permit (MDSPGP); therefore a separate review and issuance of the federal permit will be required by the U.S. Army Corps of Engineers. The federal permit is not attached.

Additionally, your project required a Wetlands Permit to be approved and issued by the Maryland Department of the Environment and the permit is attached.

A project that does not qualify for approval under the MDSPGP requires an individual Water Quality Certification (WQC) to be issued by the Maryland Department of the Environment, which is attached. Please take a moment to read and review your WQC to ensure that you understand the limits of the authorized work and all of the general and special conditions.

You should not begin any work until you have obtained all necessary State, local, and federal authorizations. Please contact Mary Phipps-Dickerson at mary.phipps-dickerson@maryland.gov or 410-901-4033 with any questions.

Sincerely,

Jonathan Stewart, Chief

Eastern Region

Tidal Wetlands Division



STATE OF MARYLAND DEPARTMENT OF THE ENVIRONMENT WATER AND SCIENCE ADMINISTRATION WATER QUALITY CERTIFICATION



20-WQC-0042

EFFECTIVE DATE: August 20, 2020 EXPIRATION DATE: August 19, 2023

CERTIFICATION HOLDER: Somerset County Solid Waste and Drainage

Department

ADDRESS: 11916 Somerset Ave

Princess Anne, Maryland 21853

PROJECT LOCATION: Tuff Street

Tylerton, MD 21866

Tyler Creek and Merlin Gut in Somerset

County

UNDER AUTHORITY OF SECTION 401 OF THE FEDERAL WATER POLLUTION CONTROL ACT AND ITS AMENDMENTS AND IN ACCORDANCE WITH §9-313 THROUGH §9-323, INCLUSIVE, OF THE ENVIRONMENT ARTICLE, ANNOTATED CODE OF MARYLAND, THE WATER AND SCIENCE ADMINSTRATION ("ADMINISTRATION") HAS DETERMINED THAT THE REGULATED ACTIVITY DESCRIBED IN STATE TIDAL WETLANDS PERMIT NUMBER 19-WP-0735 ("PERMIT") WILL NOT VIOLATE MARYLAND'S WATER QUALITY STANDARDS, IF CONDUCTED IN ACCORDANCE WITH THE CONDITIONS OF THIS CERTIFICATION AND WITH ALL TERMS AND CONDITIONS OF THE PERMIT. A COPY OF THE PERMIT, INCLUDING APPROVED PROJECT DRAWINGS AND OTHER ATTACHMENTS, IS ATTACHED HERETO AND IS HEREBY INCORPORATED BY REFERENCE.

THIS CERTIFICATION DOES NOT RELIEVE THE APPLICANT OF RESPONSIBILITY FOR OBTAINING ANY OTHER APPROVALS, LICENSES, OR PERMITS IN ACCORDANCE WITH FEDERAL, STATE, OR LOCAL REQUIREMENTS AND DOES NOT AUTHORIZE COMMENCEMENT OF THE PROPOSED PROJECT. A COPY OF THIS REQUIRED CERTIFICATION HAS BEEN SENT TO THE CORPS OF ENGINEERS.

THE CERTIFICATION HOLDER SHALL COMPLY WITH THE CONDITIONS LISTED BELOW.

SPECIAL CONDITIONS

A. The terms and conditions of Tidal Wetlands Permit No. 19-WP-0735 are hereby incorporated, by reference, into this Water Quality Certification. The Certification Holder shall comply with these conditions to ensure that the authorized activities will not result in a violation of the State's water quality standards.

GENERAL CONDITIONS

- A. The proposed project shall be constructed in a manner which will not violate Maryland's Water Quality Standards as set forth in COMAR 26.08.02. The applicant is to notify this Department ten (10) days prior to commencing work. Verbal notification is to be followed by written notice within ten (10) days.
- B. The Maryland Department of the Environment has determined that the proposed activities comply with, and will be conducted in a manner consistent with the State's Coastal Zone Management Program, as required by Section 307 of the Federal Coastal Zone Management Act of 1972, as amended.
- C. If the authorized work is not performed by the property owner, all work performed under this Tidal Wetlands License shall be conducted by a marine contractor licensed by the Marine Contractors Licensing Board (MCLB) in accordance with Title 17 of the Environment Article of Annotated Code of Maryland. A list of licensed marine contractors may be obtained by contacting the MCLB at 410-537-3249, by e-mail at MDE.MCLB@maryland.gov or by accessing the Maryland Department of the Environment, Environmental Boards webpage.
- D. The Certification Holder shall ensure the proposed project shall be constructed in accordance with the authorized plan and any authorized revisions.
- E. The Certification Holder shall ensure that all fill and construction materials not used in the project shall be removed and disposed of in a manner which will prevent their entry into waters of this State.
- F. The Certification Holder shall notify the Water and Science Administration, Tidal Wetlands Division, in writing, upon transferring property ownership or responsibility for compliance with these conditions to another person. The new owner/operator shall request, in writing, transfer of this Water Quality Certification to his/her name.
- G. The Certification Holder shall allow representatives of the Maryland Department of the Environment to inspect the authorized activities.
- H. The Certification Holder shall ensure that a copy of this Permit, including the approved plans, is available at the site until the authorized work is complete.
- I. The Certification does not relieve the Certification holder from the responsibility of obtaining all necessary federal, State, and local government authorizations.
- J. The Certification Holder shall comply with all Critical Area requirements and obtain all necessary authorizations from local jurisdiction. This Certification does not constitute authorization for disturbance in the 100-foot Critical Area Buffer. "Disturbance" in the Buffer means clearing, grading, construction activities, or removal of any size of tree or vegetation. Any anticipated Buffer disturbance requires prior written approval, before commencement of land disturbing activity, from local jurisdiction in the form of a Buffer Management Plan.

Failure to comply with these conditions shall constitute reason for suspension or revocation of the Water Quality Certification, and legal proceedings may be instituted against the Certification Holder in accordance with the Annotated Code of Maryland. In granting this certification, the Department reserves the right to inspect the operations and records regarding this project at any time.

CERTIFICATION APPROVED

D. Lee Currey, Director Water and Science Administration 8/31/2020 Date

Tracking Number: 201961162 Agency Interest Number: 134564

Effective Date: August 20, 2020

Enclosure: Executed Tidal Wetlands Permit No. 19-WP-0735 with all plans and attachments.

cc: WMA Inspection & Compliance Program



Ben Grumbles, Secretary Horacio Tablada, Deputy Secretary

August 20, 2020

Somerset County Solid Waste and Drainage Department C/o Charles Cavanaugh 11916 Somerset Ave Princess Anne, MD 21853

Via email: ccavanaugh@somersetmd.us

Re: Agency Interest Number: 134564 Tracking Number: 201961168

Tidal Authorization Number: 19-WP-0735

Dear Charles Cavanaugh:

Your application to alter tidal wetlands has been evaluated by the Tidal Wetlands Division. Your State wetlands license or permit authorizing work in tidal wetlands is attached. Please take a moment to read and review your authorization to ensure that you understand the limits of the authorized work and all of the general and special conditions.

Your project does not qualify for federal approval under the Maryland State Programmatic General Permit (MDSPGP). A separate review by the U.S. Army Corps of Engineers and issuance of the required federal permit is necessary. The federal permit is not attached. You should not begin any work until you have obtained all necessary State, local, and federal authorizations.

This State authorization is a final agency decision; there is no further opportunity for administrative review. Any person with standing, who is either the applicant or who participated in the public participation process through the submission of written or oral comments, may petition for judicial review in the circuit court in the county where the authorized activity will occur. The petition for judicial review must be filed with the court within 30 days of receipt of this decision. Please contact Mary Phipps-Dickerson at mary.phipps-dickerson@maryland.gov or 410-901-4033 with any questions.

Eastern Region

Tidal Wetlands Division



STATE OF MARYLAND DEPARTMENT OF THE ENVIRONMENT WATER AND SCIENCE ADMINISTRATION PRIVATE WETLANDS PERMIT



PERMIT NUMBER: 19-WP-0735 EFFECTIVE DATE: August 20, 2020 EXPIRATION DATE: August 19, 2023

PERMITTEE: Somerset County Solid Waste and Drainage Department

ADDRESS: 11916 Somerset Ave

Princess Anne, Maryland 21853

PROJECT LOCATION: Tuff Street

Tylerton, MD 21866

Tyler Creek and Merlin Gut in Somerset County

PURSUANT TO TITLE 16 OF THE ENVIRONMENT ARTICLE, ANNOTATED CODE OF MARYLAND, AND CODE OF MARYLAND REGULATIONS 26.24, Somerset County Solid Waste and Drainage Dept ("PERMITTEE") IS AUTHORIZED BY THE WATER AND SCIENCE ADMINISTRATION ("ADMINISTRATION") TO CONDUCT THE FOLLOWING REGULATED ACTIVITY IN PRIVATE WETLANDS, IN ACCORDANCE WITH THE CONDITIONS OF THIS PERMIT AND THE ATTACHED PLANS APPROVED BY THE ADMINISTRATION'S TIDAL WETLANDS DIVISION ON August 20, 2020, AND PREPARED BY Somerset County Solid Waste and Drainage Department AND INCORPORATED HEREIN:

- 1. Perform ditch maintenance on 30,255 linear feet of tidal ditches.
 - a. Along 1,880 linear feet where an earthen berm exists, the excavated material will be used to repair breaches.
 - b. Where there is no berm, the excavated material will be placed on the adjacent marsh at a maximum of 6 inches deep.
- 2. Remove and replace an existing tide gate (Tide Gate #1) with a 24-inch flap tide gate approximately 15 feet downstream. If Tide Gate #1 cannot be removed, excavate a new 30-foot long by 5-foot wide ditch through vegetated tidal wetlands to divert flow around the deteriorated tide gate.
- 3. Perform maintenance on Tide Gate #2.

SPECIAL CONDITIONS

- A. The Permitee shall not enlarge or change the length, width, or shape of the existing ditch from its original design dimensions and configurations.
- B. The Permitee shall place all excavated material on the upland berm in such a way that it does not cause a sedimentation problem, adversely impact the function of the natural floodplain, and prevents the loss of material to waters of the State of Maryland.
- C. The Permitee shall submit evidence that easements have been obtained from adjacent property owners prior to beginning the authorized work.

D. The Permitee shall deploy and maintain a turbidity curtain tightly around and channelward of the project area prior to any excavation and backfilling along the shoreline through completion of any excavation and backfilling along the shoreline

GENERAL CONDITIONS

- A. The Maryland Department of the Environment has determined that the proposed activities comply with, and will be conducted in a manner consistent with the State's Coastal Zone Management Program, as required by Section 307 of the Federal Coastal Zone Management Act of 1972, as amended.
- B. The Permittee shall comply with all Critical Area requirements and obtain all necessary authorizations from local jurisdiction. This Permit does not constitute authorization for disturbance in the 100-foot Critical Area Buffer. "Disturbance" in the Buffer means clearing, grading, construction activities, or removal of any size of tree or vegetation. Any anticipated Buffer disturbance requires prior written approval, before commencement of land disturbing activity, from local jurisdiction in the form of a Buffer Management Plan.
- C. If the authorized work is not performed by the property owner, all work performed under this Tidal Wetlands License shall be conducted by a marine contractor licensed by the Marine Contractors Licensing Board (MCLB) in accordance with Title 17 of the Environment Article of Annotated Code of Maryland. A list of licensed marine contractors may be obtained by contacting the MCLB at 410-537- 3249, by e-mail at MDE.MCLB@maryland.gov or by accessing the Maryland Department of the Environment, Environmental Boards webpage.
- D. The Permittee certifies real property interest in the contiguous upland.
- E. This Permit does not relieve the Permittee from the responsibility of obtaining all necessary federal, State and local government authorizations.
- F. The Permittee shall obtain an approved sediment and erosion control plan from the local soil conservation district when the area disturbed is greater than 5000 square feet or 100 cubic yards of fill.
- G. The Permittee shall ensure that a copy of this Permit, including the approved plans, is available at the site until the authorized work is complete.
- H. The Permittee shall make every reasonable effort to design and construct the structure or perform the activity authorized in this permit in a manner which minimizes adverse impacts on natural resource values, including water quality, plants, wildlife, plant and wildlife habitat, and on historic property values.
- I. The Secretary of the Environment may suspend or revoke a permit if the Secretary finds that the Permittee has not complied with any condition or limitation in the permit or has exceeded the scope of the authorized activities.

- J. The Permittee shall indemnify, defend and hold harmless the State of Maryland, its officials, officers, and employees from and against any and all liability, suits, claims and actions of whatever kind, caused by or arising from the work authorized by the Permit.
- This Permit is valid only for use by the Permittee. Permission for transfer of the Permit shall be K. obtained from the Water and Science Administration, Tidal Wetland Division. The terms and conditions of this Permit shall be binding on any assignee or successor in interest of the Permit.
- The Permittee shall allow representatives of the Maryland Department of the Environment to L. inspect the authorized activities.
- The Permittee shall notify the Maryland Department of the Environment, Water and Science M. Administration, Compliance Program at least 10 day before starting the authorized activities at (410) 901-4020.
- N. Upon completion of the authorized activities, the Permittee shall notify the Maryland Department of the Environment, Water and Science Administration, Compliance Program at (410) 901-4020.

Date

By authority (' ' ' ' ' ' ' ' ' ' ' ' ' ' ' ' ' '	nent:
Spather Melson	8/24/2020

r

Wetlanus and waterways rrogram

Tidal Wetland Revie

Heather No

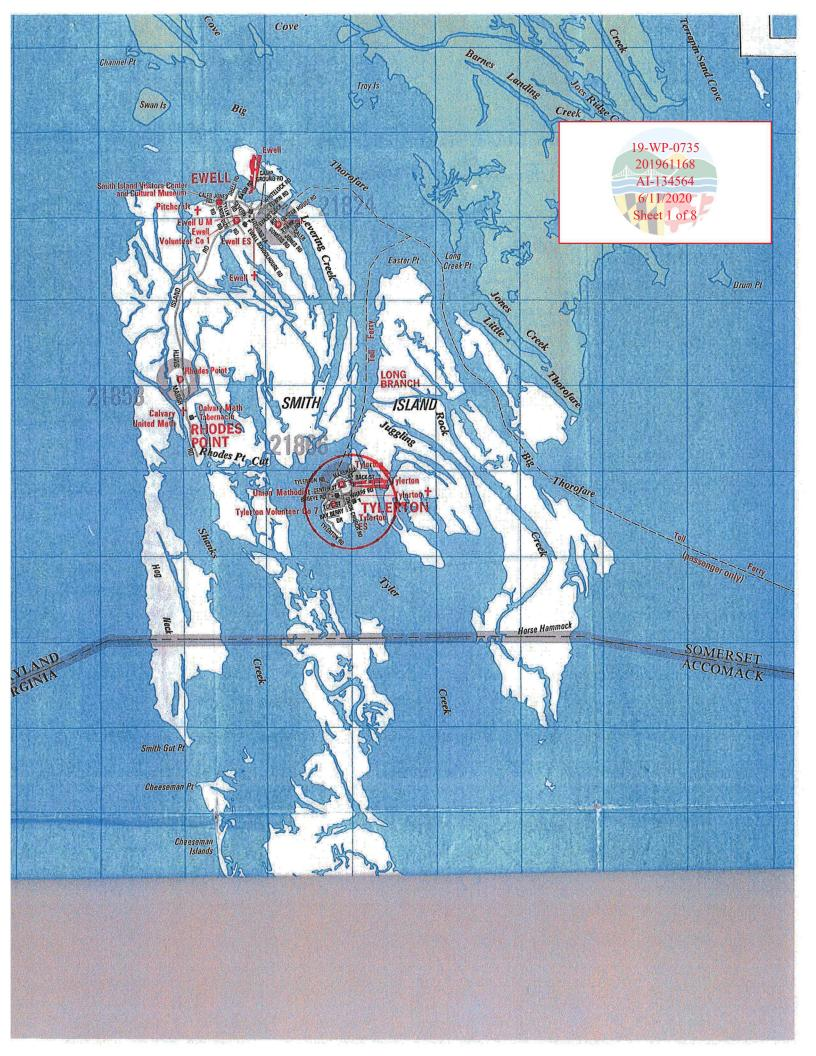
Supervisor Concurre

Tracking Number: 1

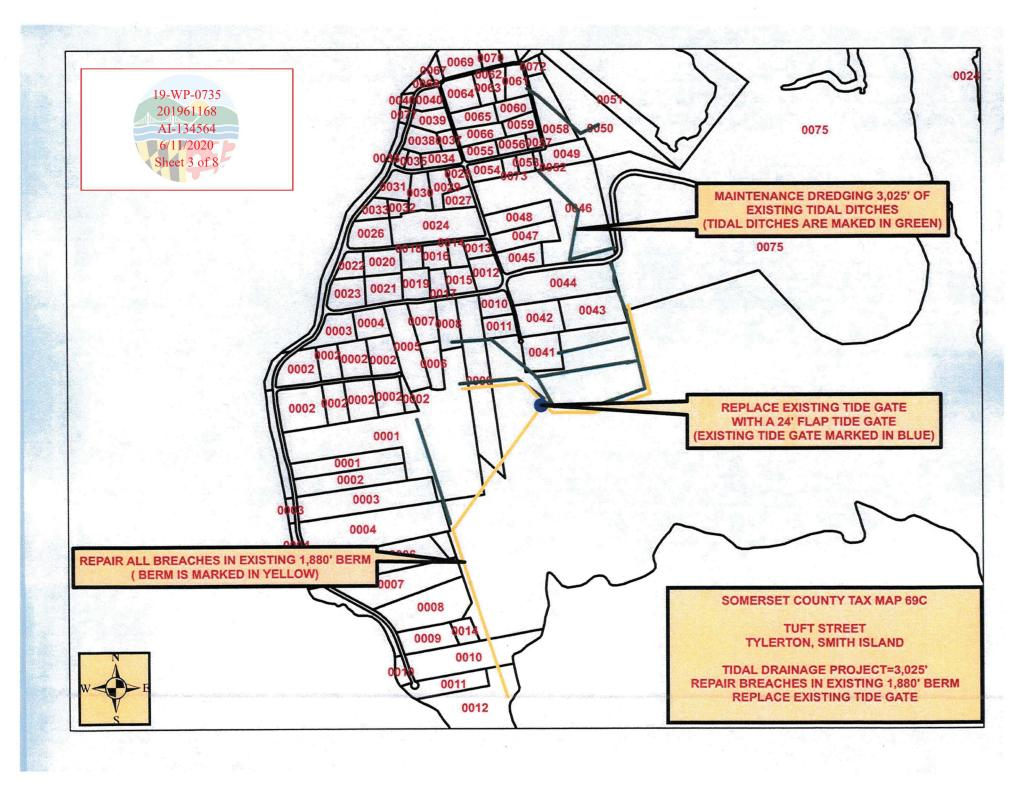
Agency Interest Number: 134564


Enclosure: Plans dated June 11, 2020

cc: WSA Inspection & Compliance Program







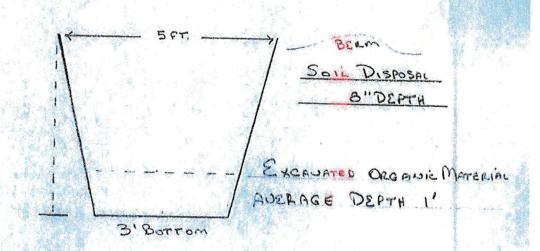






DITCH CROSS SECTION

Scale 1/2 = 1"

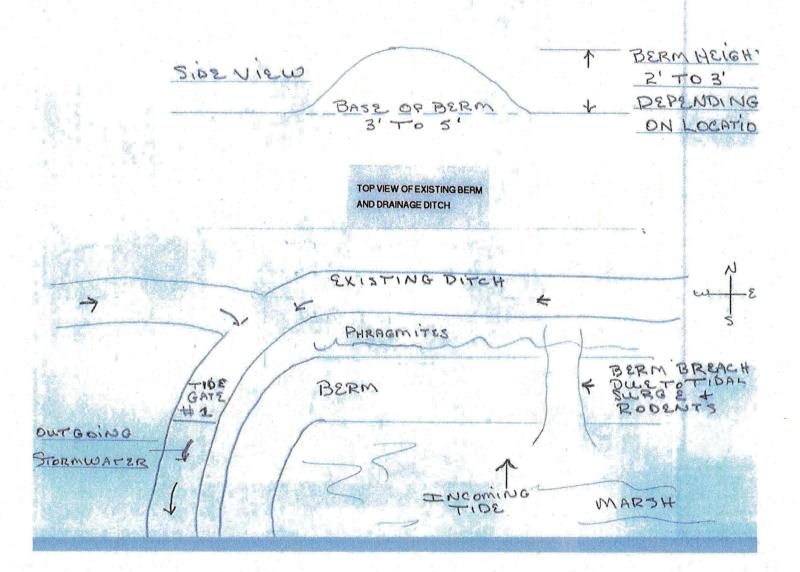


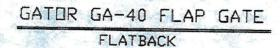
TUFT STREET DRAINAGE PROJECT

TYLERTON, SMITH ISLAND

19-WP-0735 201961168 AI-134564 6/11/2020 Sheet 7 of 8

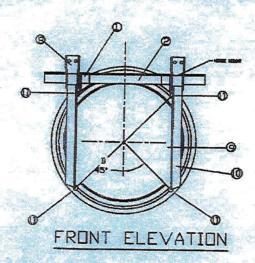
EXISTING CONDITIONS





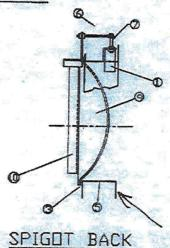
GATES AVAILABLE IN SIZES 12' - 72'

NOMENCLATURE DRAWING



HINGE SUPPORT BRACKET
 HINGE SUPPORT BAR
 SEAL
 GASKET
 RING
 HORIZONTAL HINGE ADJUSTMENT ASSEMBLY
 VERTICAL HINGE ADJUSTMENT ASSEMBLY
 HINGE MOUNT
 HEAD

HEAD SUPPORT BAR
VALL-MOUNTING BOLT HOLES



19-WP-0735 201961168 AI-134564 6/11/2020 Sheet 8 of 8

