



# I-95 ETL Northbound Extension Program Phase I Permit Modification

# Virtual MDE Public Hearing March 4, 2021

mdta.maryland.gov/I95ETLNB/home.html I95ETLNB@mdta.maryland.gov



## MDTA Project Team

#### Brian Wolfe, PE

Director of Project Development MDTA Project Manager

Michael Rothenheber, PE, AICP
Leyla Lange
Consultant GEC

**Project Email** 

195ETLNB@mdta.maryland.gov

- Maryland Transportation Authority (MDTA) is responsible for constructing, managing, operating, and improving toll facilities in Maryland.
- All MDTA projects and services are funded through toll dollars.





## Discussion Overview

- I-95 ETL Northbound Extension
   Program Overview
- Design Changes that Impact Phase I Permit
- Overview of Proposed Mitigation Plan







## Purpose and Need







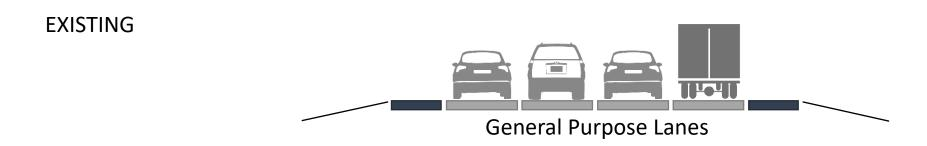
Provide congestion relief and reduce travel times

Improve safety for users

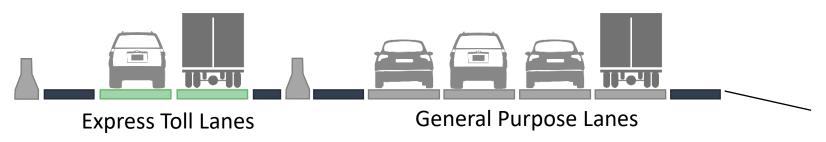
Increase quality of life



## Northbound I-95 Mainline Typical Sections



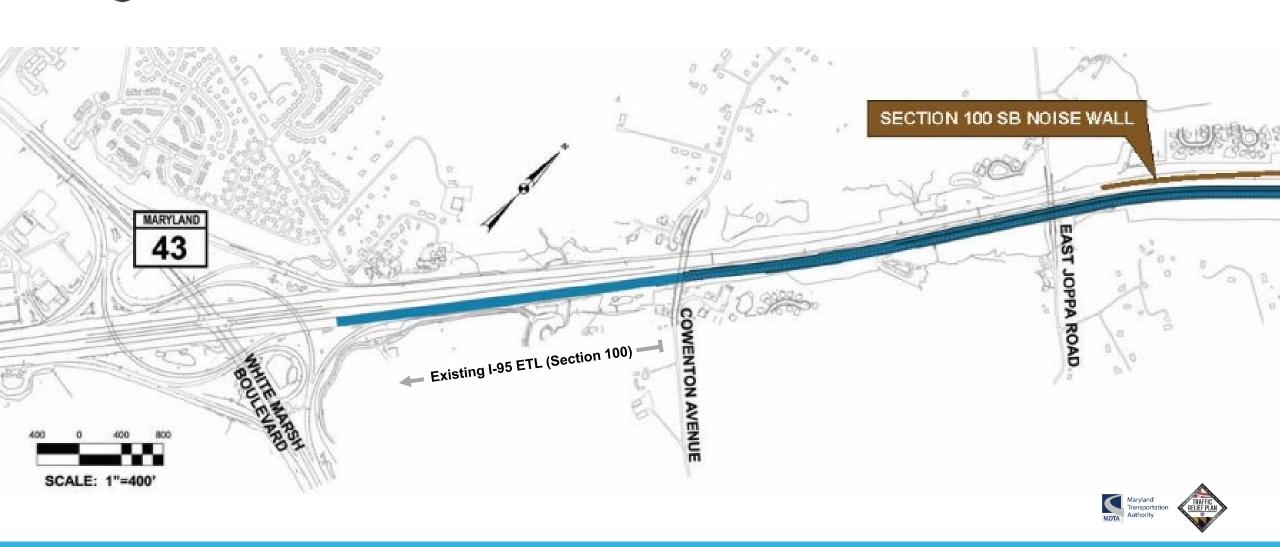
**PROPOSED** 



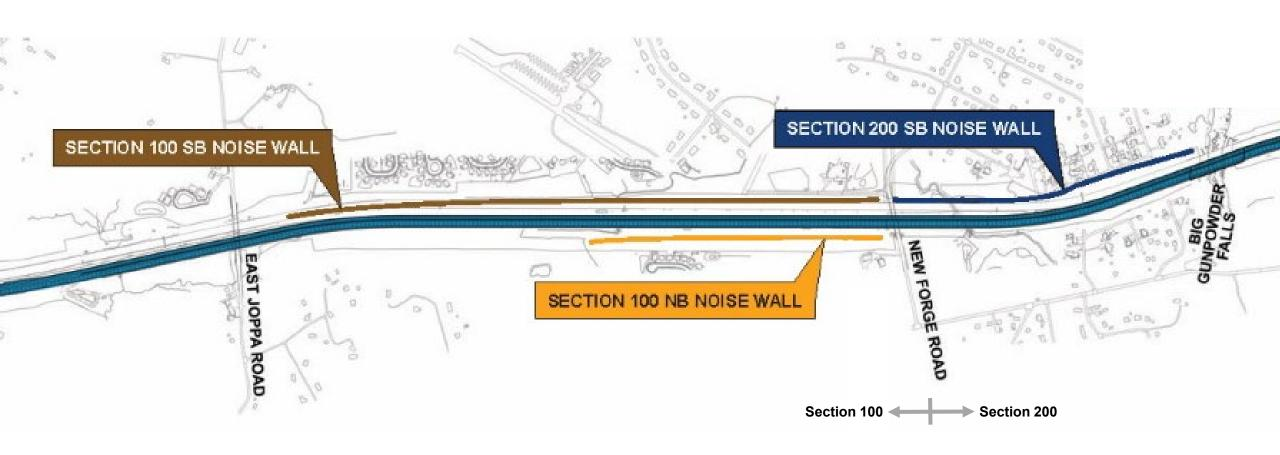


#### **INTERSTATE** I-95 EXPRESS TOLL LANES (ETL) NORTHBOUND EXTENSION RAPHEL ROAD OVERPASS RECONSTRUCTION SECTION 200 SB NOISE WALL TWO-LANE ETL EXTENSION BRADSHAW ROAD OVERPASS MARYLAND 43 SECTION 100 NB NOISE WALL Section 100 Section 200 OLD JOPPA ROAD OVERPASS RECONSTRUCTION Existing I-95 ETL (Section 100) **IMPLEMENTATION SEQUENCE** ANTICIPATED CONSTRUCTION SCHEDULE CONTRACT PHASE I **BRADSHAW ROAD** COMPLETED **OVERPASS RECONSTRUCTION** KH-3013 SECTION 100 SB NOISE WALL COMPLETED MARYLAND 24 KH-3016 SECTION 100 NB NOISE WALL COMPLETED I-95 NB TWO-LANE ETL EXTENSION TO MD 152 SPRING 2021 – SUMMER 2024 RAPHEL ROAD OVERPASS RECONSTRUCTION SECTION 200 NB NOISE WALL OLD JOPPA ROAD COMPLETED OVERPASS RECONSTRUCTION I-95 NB AUXILIARY LANE MD 152 TO MD 24 SPRING 2019 – SUMMER 2021 KH-3010 MODIFY MD 24/MD 924 RAMP 400 0 400 800 WINTER 2020/21 -KH-3014 SECTION 200 SB NOISE WALL **SPRING 2022** Maryland



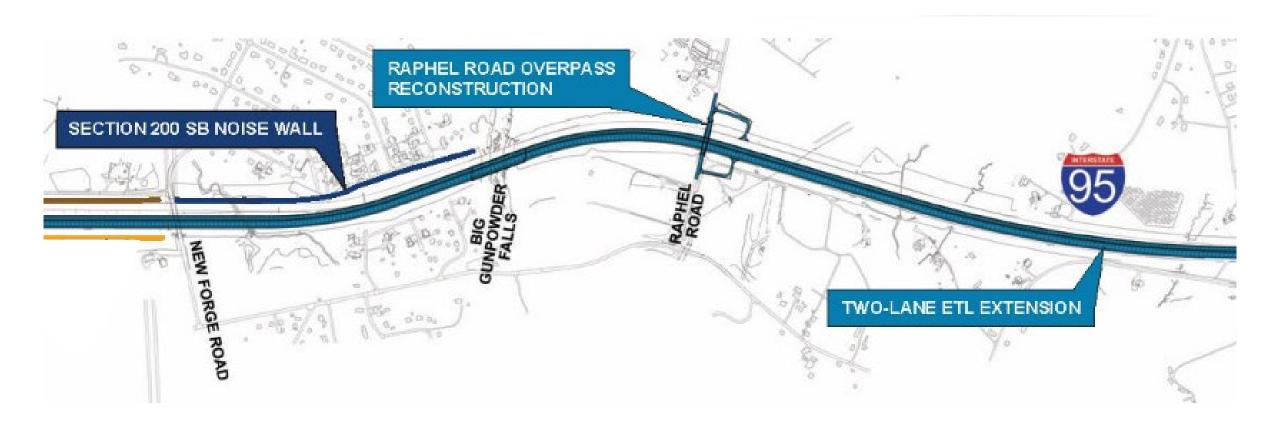






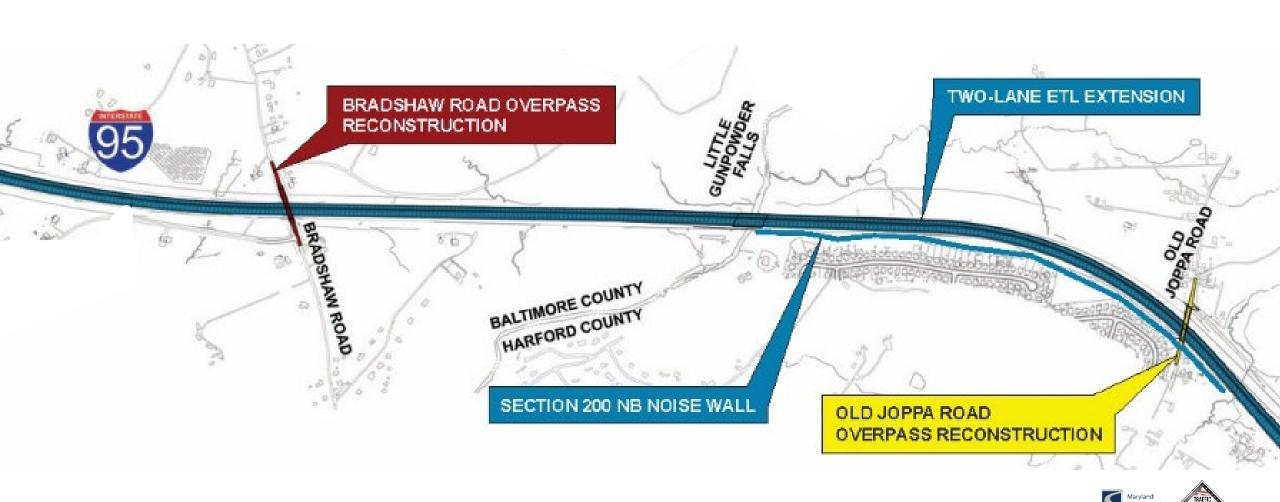




















## Resource Impacts and Mitigation Requirements

	Current Impacts		<b>Change From Permit Impacts</b>	
Resource	Permanent	Temporary	Permanent	Temporary
Emergent Nontidal Wetland (SF)	29,868	10,363	23,472	-171
Scrub-Shrub Nontidal Wetland (SF)	1,135	0	-16,351	-22,930
Forested Nontidal Wetland (SF)	77,349	19,160	76,621	19,160
Vernal Pool Nontidal Wetland (SF)	420	0	420	0
Forested/Emergent Nontidal Wetland (SF)	4,056	0	189	0
25-foot Nontidal Wetland Buffer (SF)	282,816	42,618	188,343	-2,070
Total Perennial Waterway (LF)	2,105	721	19	-31,033
Total Intermittent Waterway (LF)	4,218	596	610	-20,004
Total Floodplain (SF)	193,262	34,653	-61,426	7,998
	Required Mitigation (MDE)		Change From Permit	
			Required Mitigation (MDE)	
Wetlands (SF)	196,208		145,650	
Waterways (LF)	1,943*		-2,062*	
*1.771 LF of impacted streams were already mitigated for under the Section 100 mitigation				

package, and are not included in these totals Decrease in impact

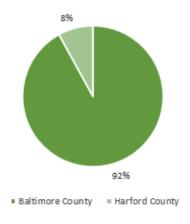
Increase in impact



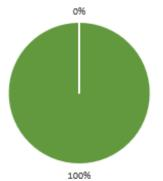


## Location of Impacts vs. Mitigation

#### Wetland Impacts





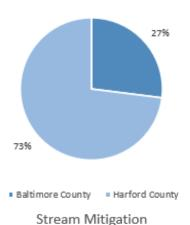


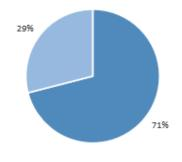
Resource Location Breakdown						
		Per County				
Resource		Baltimore	Harford			
Wetlands	Roadway Impacts	92%	8%			
	Mitigation	100%	0%			
Streams	Roadway Impacts*	27%	73%			
	Mitigation*	71%	29%			

\*1,771 LF of impacted streams were already mitigated for under the Section 100 mitigation package, and are not included in these totals; Section 100 impacts and mitigation are entirely located in Baltimore County

All impacts and mitigation sites are located within the Gunpowder-Patapsco Watershed

#### Stream Impacts



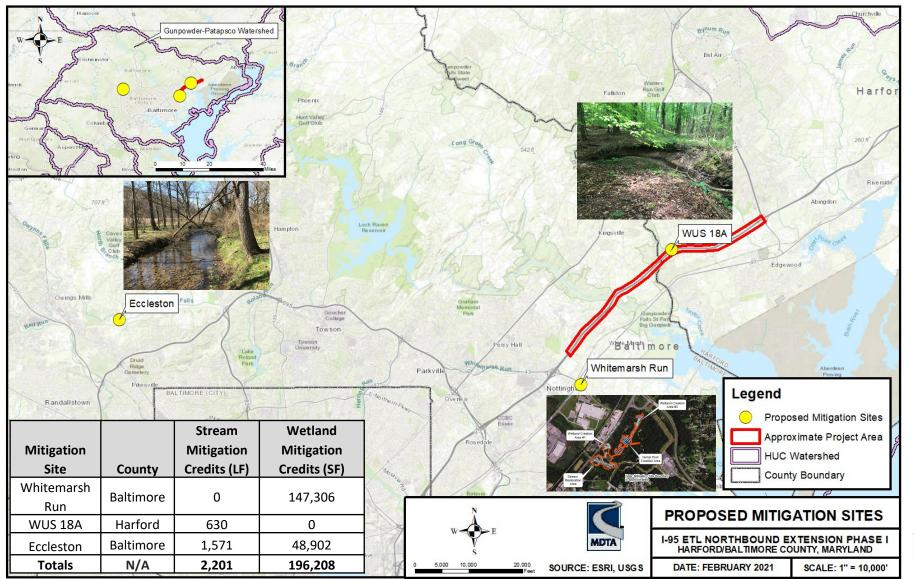


Baltimore County Barford County



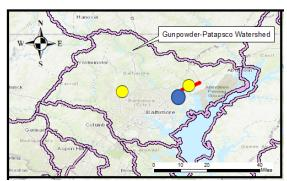








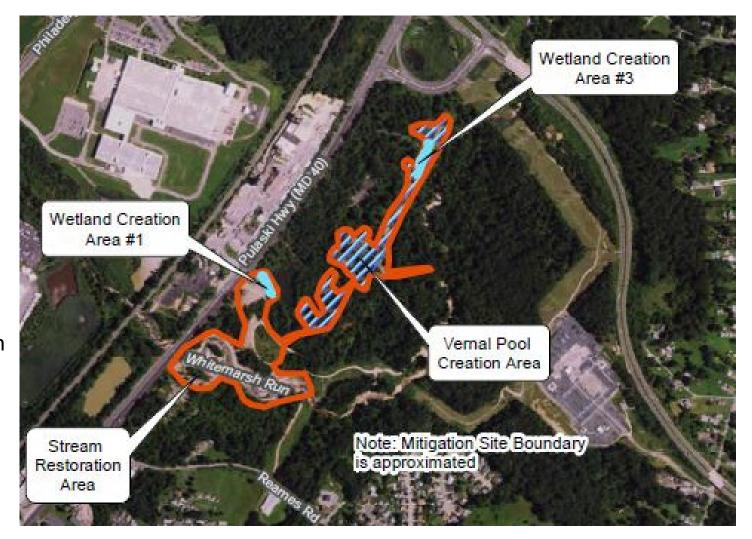




#### Whitemarsh Run

147,306 square feet of wetland mitigation credits

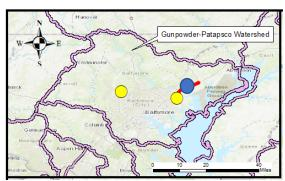
Originally wetland and stream mitigation for Section 100











# WUS 18A along SB I-95 within MDTA R-O-W

630 linear feet of stream mitigation credits

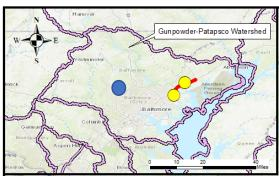
Restoration design will return the stream to a more natural sinuosity and address bank erosion











#### **Eccleston**

1,571 linear feet of stream mitigation credits and 48,902 square feet of wetland mitigation credits

Reconnecting stream to floodplain, restoring sinuosity, removing fish blockages and creating wetlands





### FORMAL TESTIMONY SESSION

All testimonies will be part of the public record and considered for the final determination by the Department.

Attendees will be called upon to provide testimony in the following order \*:

- Elected officials
- Representatives of any government agencies
- Members of the public
- \* Upon announcement, please click icon on the control panel on right side of the screen to raise the hand.